







# Coachella Valley-San Gorgonio Pass Rail Corridor Service Public Hearing June 22, 2021



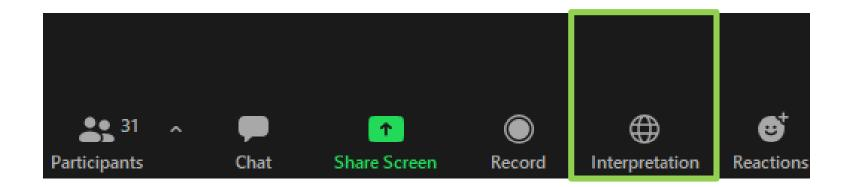






## **Interpretation Assistance**

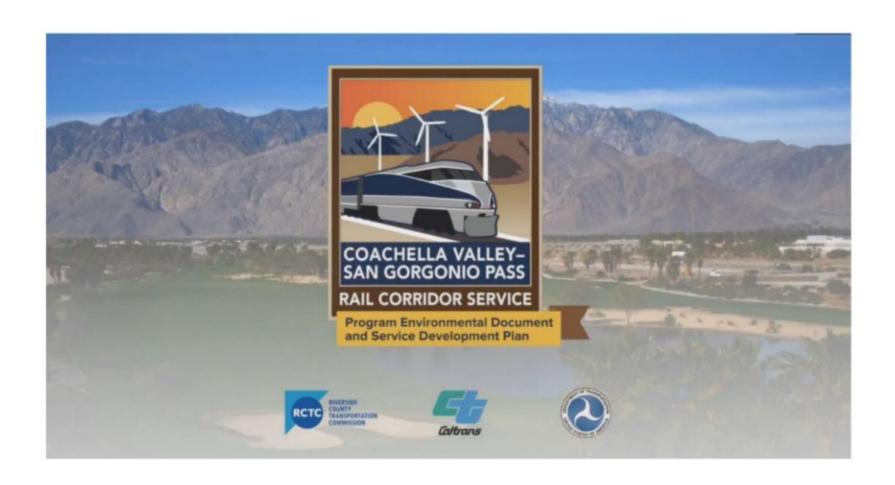
Para oír la presentación en español, haga clic en el botón de traducción de Zoom en la parte inferior de la pantalla.



#### Introductions

- Amanda Ciampolillo Federal Railroad Administration
- Sheldon Peterson Riverside County Transportation Commission
- JD Douglas HDR

## **Program Video**



## **Presentation Agenda**

- Overview
- Purpose and Need
- Program History
- Prior Planning Activities
- Alternatives Considered
- Document Availability and Opportunity to Comment
- Q&A
- Public Comment Period



#### Overview

Today's focus is the Coachella Valley-San Gorgonio Pass Rail Corridor Service Tier 1 Program Environmental Impact Statement/Environmental Impact Report and potential environmental impacts identified. This meeting will provide you the opportunity to comment on the draft environmental document.

While commenting, participants are encouraged to:

- Explain the basis for their comments,
- Submit data or references offering facts, reasonable assumptions based on facts, or expert opinion supported by facts, and
- Submit the name of a contact person who will be available for later consultation, if necessary.



#### Overview

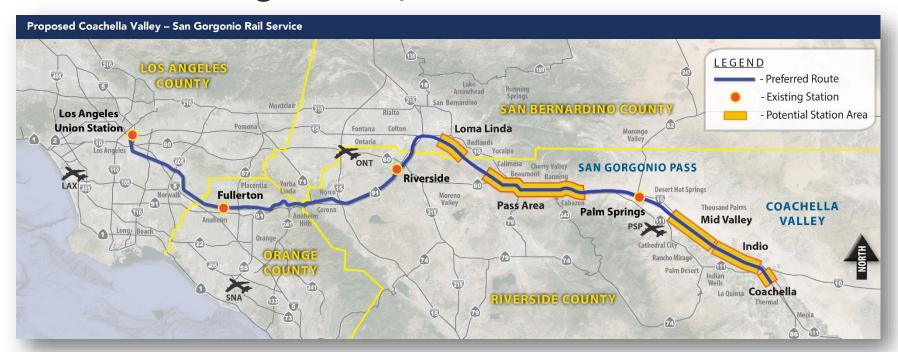
# What is the Coachella Valley-San Gorgonio Pass Rail Corridor Service Program?

- The Federal Railroad Administration, the California Department of Transportation, and the Riverside County Transportation Commission are studying a 144-mile passenger rail service corridor between Los Angeles and the Coachella Valley
- Service would extend from Los Angeles Union Station to Indio or Coachella



## Program Overview – Study Area

#### Where is the Program Study Area?



#### **Passenger Rail Service Studied**

Two round trips per day between Los Angeles and Coachella Valley Up to six potential stations east of Colton

## Purpose & Need

**Purpose:** Provide safe, reliable, and convenient intercity passenger rail service with capability to meet future mobility needs of residents, businesses, and visitors

#### Need:

- Regional population and employment growth
- Limited and constrained travel options
- Serve disadvantaged communities
- Help conform to air quality regulations



## Program Purpose – Service Objectives

#### What objectives would the service achieve?

- More convenient, faster, frequent service than existing transit
- An alternative to driving that offers reliable schedules
- An affordable transportation service
- Improve regional travel options for transit-dependent people
- Serve expected growth within the program corridor
- Help conform to air quality regulations



#### Why Amtrak Intercity Service and not Metrolink?

- Intercity service with over 3 hours travel time is preferred to have larger, reclining seats and access to the lounge car.
- Early Draft Schedules (limited stops)

LAUS to Indio	Trip 1	Trip 2
LAUS	10:20 AM	3:20 PM
Fullerton	10:55 AM	3:55 PM
Riverside	11:39 AM	4:39 PM
Palm Springs	12:59 PM	5:59 PM
Indio	1:23 PM	6:23 PM

Indio to LAUS	Trip 1	Trip 2	
Indio	9:32 AM	3:32 PM	
Palm Springs	9:59 AM	3:59 PM	
Riverside	11:22 AM	5:22 PM	
Fullerton	12:06 PM	6:06 PM	
Los Angeles	12:40 PM	6:40 PM	

- Congress has authorized Amtrak to operate on private railroads, with some track improvements. Metrolink does not have that authorization.
- Intercity service is funded by the state agencies not local funds.

#### **Program History & Prior Planning Activities**

1991

Initial Feasibility Studies: Evaluated one or two daily longdistance rail round-trips between Los Angeles and Indio

2010-2013

Additional Feasibility Studies

2013-2016

Market Assessment/Alternatives Analysis: Evaluated five alternatives to determine the preferred alignment

**July 2016** 

Finalized Alternatives Analysis/Preferred Route Advances for Environmental Studies

Fall 2016 – Summer 2021 Tier 1/Program EIS/EIR: Held public scoping meetings and completed studies for Draft EIS/EIR for public review

#### Where are we in the process?

2016 Future Program-Level Conceptual Alternatives Final Design & (Tier 1) EIS/EIR Analysis Engineering & Construction & & Service Project-Level Operations Development (Tier 2) Plan Environmental Analyses

#### What will be prepared?

- Service Development Plan (SDP)
  - Analysis of service levels, infrastructure needs, route modeling, station catchment areas, and connectivity
- Program-Level (Tier 1) EIS/EIR
  - Joint National Environmental Policy Act (NEPA)/
     California Environmental Quality Act (CEQA) process
  - Addresses likely environmental effects associated with type of rail service proposed in corridor
  - Provides basis for subsequent phases or tiered environmental documents (Tier 2 Project Level)

- <u>Tier 1 Program-level</u> process will satisfy both federal and state environmental requirements (EIS + EIR)
  we are HERE
  - ✓ Evaluates effects of implementing service (regional context)
  - ✓ Identifies broad areas of potential environmental effects associated with program construction and operation and the resources that could be potentially affected in the study area.
  - ✓ Procedural planning document only (i.e., not associated with any project construction)
- <u>Tier 2 Project-level</u> environmental process for infrastructure improvements to <u>follow</u> program-level\_EIS/EIR
  - ✓ Tier 2 would analyze site-specific impacts based on the infrastructure improvements identified in the SDP
  - Once approved, next steps (e.g., construction permitting, etc.) can commence

#### The Program-Level (Tier 1) Draft EIS/EIR evaluates topics, including:

- ✓ Land Use and Planning
- ✓ Transportation
- ✓ Visual Quality and Aesthetics
- ✓ Air Quality and Greenhouse Gases
- ✓ Noise and Vibration
- ✓ Jurisdictional Waters and Wetland Resources
- ✓ Biological Resources
- ✓ Floodplains, Hydrology, and Water Quality
- ✓ Geology, Soils, Seismicity, and Paleontological Resources







#### Topics, continued:

- ✓ Hazards and Hazardous Materials
- ✓ Public Utilities and Energy
- ✓ Cultural Resources
- ✓ Parklands and Community Services
- ✓ Safety and Security
- ✓ Socioeconomics and Communities Affected
- ✓ Cumulative Effects
- Environmental Justice Effects
- ✓ Section 4(f)/6(f) Resources







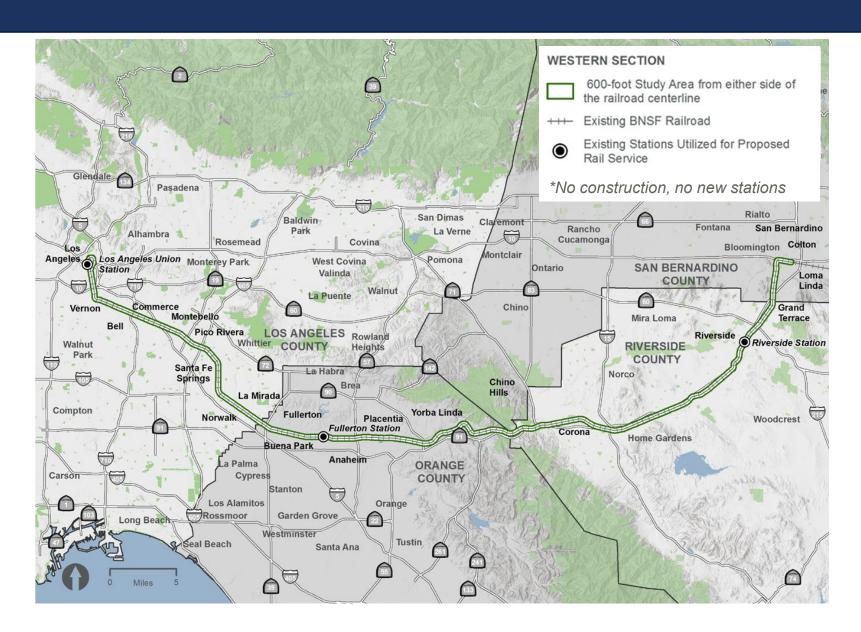
#### **Alternatives Considered**

The Program-Level (Tier 1) Draft EIS/EIR includes the analysis of:

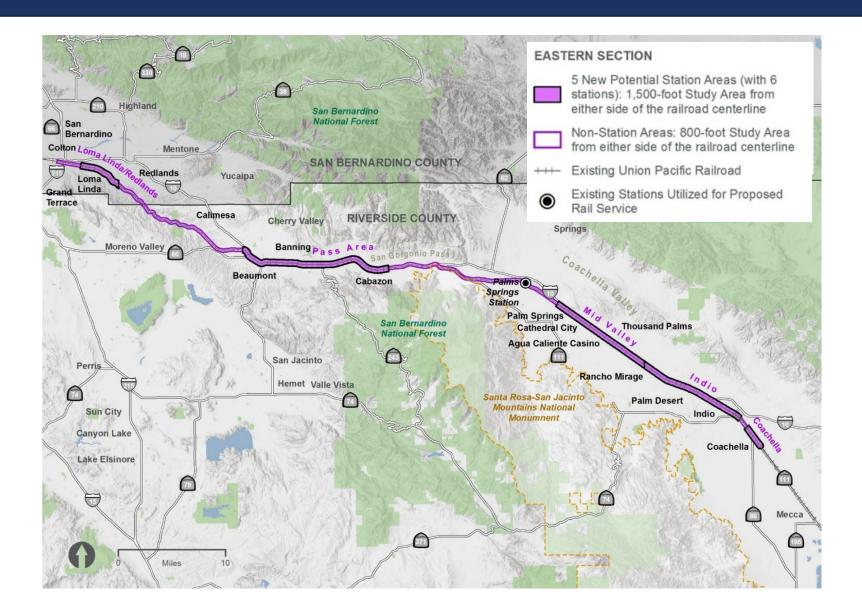
	Daily Train Trips	Eastern Terminus	# of Stations East of Colton	New Third Track in Eastern Section
No Build	None	N/A	0	N/A
Option #1	Two round trips	Coachella	6	Colton to Coachella
Option #2	Two round trips	Indio	5	Colton to Indio
Option #3	Two round trips	Indio	5	Colton to approx. Mid Valley



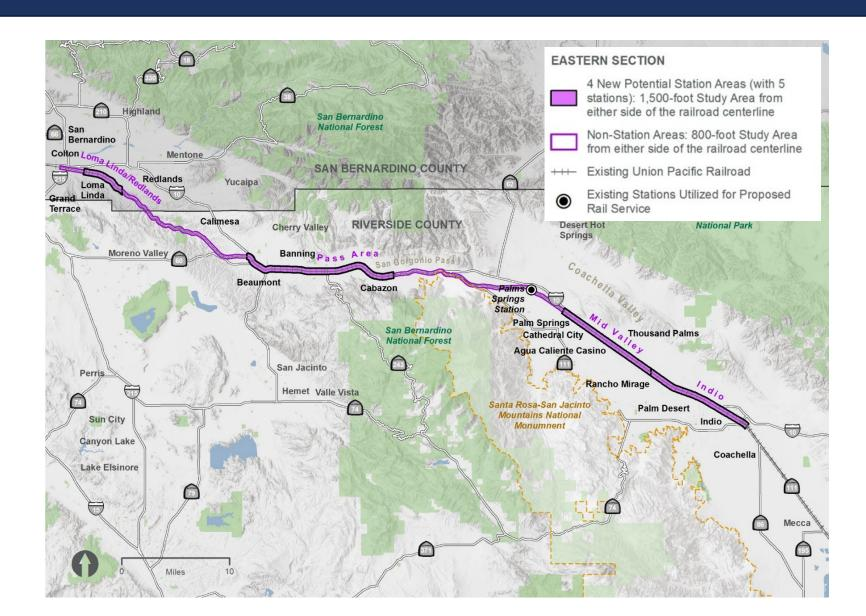
#### **Western Section**



#### **Eastern Section: Coachella Terminus**



#### **Eastern Section: Indio Terminus**



#### **Document Availability and Opportunity to Comment**

The Draft Tier 1/Program EIS/EIR was released on May 21, 2021 and will be available for public comment until July 6, 2021.

Digital copies of the full Draft Tier 1/Program EIS/EIR are available to review on the following web pages:

- RCTC website
   RCTC.org/cvrail
- FRA website https://railroads.dot.gov/environment/environmentalreviews/coachella-valley-san-gorgonio-pass-corridor-investment-plan
- Regulations.gov
   https://www.regulations.gov/document/FRA-2021-0048-0002



#### **Document Availability and Opportunity to Comment**

## Printed copies of the Draft Tier 1/Program EIS/EIR Executive Summary are available for review at:

- Los Angeles Union Station/Metro Library and Archive
- Fullerton Public Library
- Arlington Library
- Riverside County Transportation Commission Offices (by appointment only)
- Colton Public Library
- Loma Linda Branch Library
- A.K. Smiley Public Library
- Beaumont Library
- Banning Public Library
- Palm Springs Public Library
- Riverside County Indio Branch Library
- Riverside County Coachella Branch Library



#### **How To Submit Comments**

Public Comment Period: May 21, 2021 to July 6, 2021

Please submit comments on the Draft Tier 1/Program EIS/EIR via the following methods:

**During the Public Hearings: TODAY** & June 26, 2021

Via Online form: https://www.regulations.gov/docket/FRA-2021-0048-0002

**Via Mail\*:** Federal Railroad Administration

Amanda Ciampolillo, Environmental Protection Specialist

1200 New Jersey Avenue SE

Washington, DC 20590

\*Comments that are mailed in should be postmarked July 6, 2021 or earlier.

## **Next Virtual Public Hearing**

Saturday, June 26, 2021 9:00 AM

Register at: https://bit.ly/2Saioel

Meeting ID: 991 1521 8303

\*Spanish interpretation and English closed captioning will be available on Zoom

English & Spanish recordings of the public hearings will be posted on the project website



## Questions?

\*This portion of the agenda is for clarifying questions only.

Please save your official comments for the next agenda item.









## **Comments Today**



3 minutes per speaker



#### To request to speak:

- Zoom app users: Raise hand feature
- Call-in users: Dial \*9 to raise your hand





#### When it is your turn to speak:

- Zoom app users: You will be unmuted
- Call-in users: Dial \*6 to unmute your mic when you hear your number announced

## **Stay Involved**

Coachella Valley – San Gorgonio Pass Rail Corridor Study

Email: CVrail@rctc.org

**RCTC Website:** RCTC.org/cvrail

Facebook: facebook.com/CVRailProject

#### **FRA Website:**

https://railroads.dot.gov/environment/environmental-reviews/coachella-valley-san-gorgonio-pass-corridor-investment-plan

#### We're Here to Take Your Comment!



#### To request to speak:

- Zoom app users: Raise hand featureCall-in users: Dial \*9 to raise your hand



#### When it is your turn to speak:

- Zoom app users: You will be unmuted
- Call-in users: Dial \*6 to unmute your mic when you hear your number announced